

### **Cambridge International Examinations**

Cambridge International Advanced Subsidiary and Advanced Level

GEOGRAPHY 9696/21

Paper 2 Advanced Physical Options


October/November 2014

**INSERT** 

1 hour 30 minutes

### READ THESE INSTRUCTIONS FIRST

This Insert contains all the Figures and the Photograph referred to in the questions.



CAMBRIDGE International Examinations

Fig. 1 for Question 2

Stages in the development of karst landforms in an area of tropical limestone

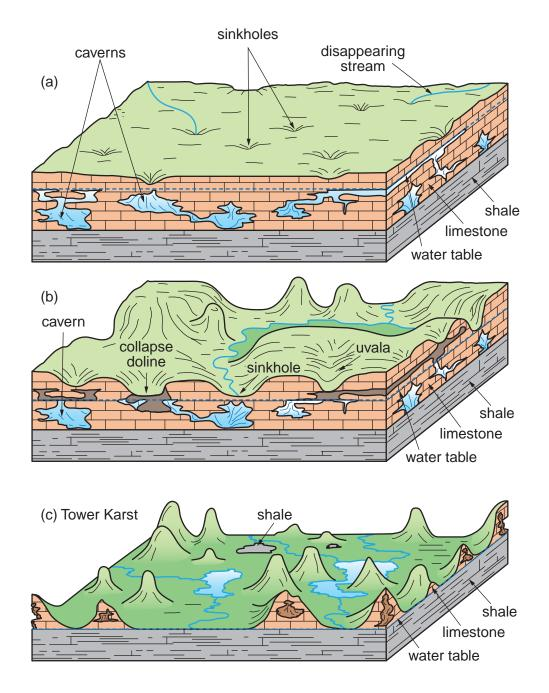


Fig. 2 for Question 4

Coastal sediment cell subject to shoreline management

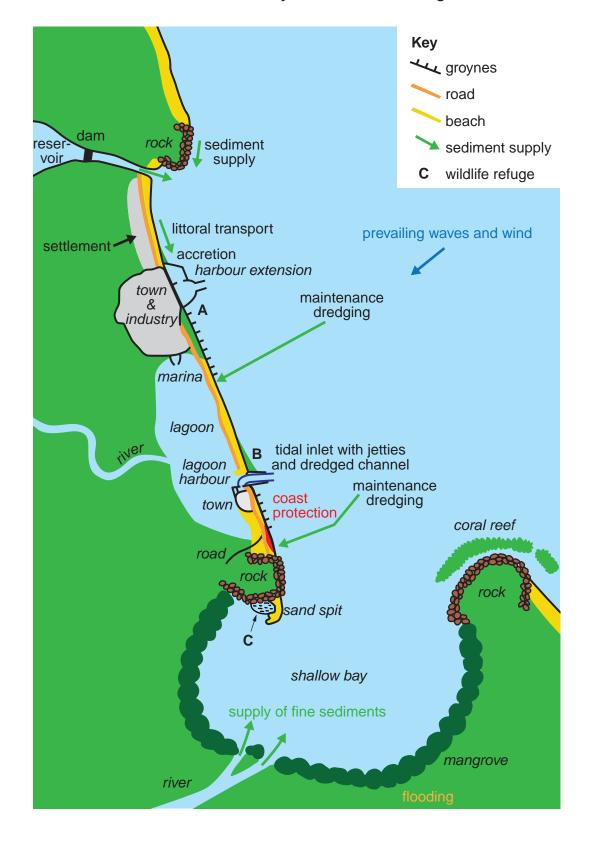
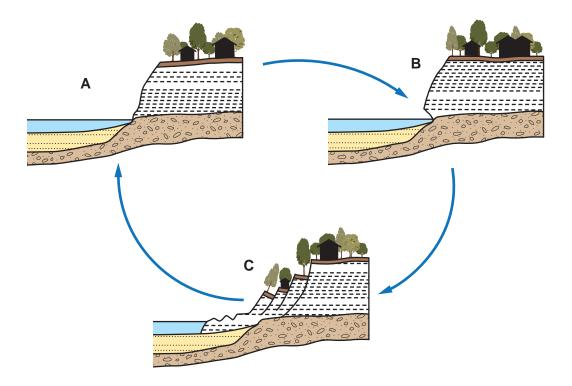


Fig. 3 for Question 5


The development of a landslide on a cliff or river bluff



5

Photograph A for Question 7

Vegetation in an area of a hot and dry climate



6

# **BLANK PAGE**

7

# **BLANK PAGE**

8

#### **BLANK PAGE**

#### Copyright Acknowledgements:

 Question 2
 Fig. 1
 © http://go.owu.edu/~jbkrygie/krygier\_html/geog\_111\_lgeog\_111\_lo/geog\_111\_lo/geog\_111\_takehome.html

 Question 4
 Fig. 2
 © http://www.townplanning.sabah.gov.my/iczm/Reports/Shoreline%20Management/mst21.jpg

 Question 5
 Fig. 3
 Adapted from: © http://www.maine.gov/dacf/mgs/hazards/landslides/facts/landslide.htm

Question 7 Photograph A © Jacques Jangoux 2007.

Permission to reproduce items where third-party owned material protected by copyright is included has been sought and cleared where possible. Every reasonable effort has been made by the publisher (UCLES) to trace copyright holders, but if any items requiring clearance have unwittingly been included, the publisher will be pleased to make amends at the earliest possible opportunity.

Cambridge International Examinations is part of the Cambridge Assessment Group. Cambridge Assessment is the brand name of University of Cambridge Local Examinations Syndicate (UCLES), which is itself a department of the University of Cambridge.